Memorandum to the City of Markham Committee of Adjustment (Amended) May 25, 2023

File:	A/047/23
Address:	4 Elspeth Place, Markham (Thornhill)
Applicant:	Dorsa Malek
Agent:	topdot inc. (Hamia Aghaiemeybodi)
Hearing Date:	Wednesday, May 31, 2023

The following comments are provided on behalf of the West District.

The Applicant is requesting relief from the following "Second Density Single Family Residential (R2)" zone requirements of By-law 2237, as amended, as it relates to a proposed two-storey single detached dwelling. The variance requested are to permit:

### a) Amending By-law 101-90, Section 1.2 (i):

a maximum building height of 8.5 metres, whereas the By-law permits a maximum flat roof building height of 8 metres;

#### b) Amending By-law 101-90, Section 1.2 (vii):

a maximum floor area ratio of 55.0 percent, whereas the By-law permits a maximum floor area of 50 percent;

#### c) <u>By-law 2237, Section 3.7:</u>

a basement window well encroachment of 56 inches, whereas the By-law permits a maximum encroachment of 18 inches into the required front yard setback.

### BACKGROUND

### **Property Description**

The 907.16 m<sup>2</sup> (9,764.59 ft<sup>2</sup>) Subject Lands are located on the north side of Elspeth Place, east of Grandview Avenue, and south of Pinevale Road (refer to Appendix "A" – Aerial Photo). The Subject Lands are located within an established residential neighbourhood comprised of a mix of one and two-storey detached dwellings.

There is an existing 247.58 m<sup>2</sup> (2,665 ft<sup>2</sup>) two-storey detached dwelling on the Subject Lands which was constructed in 1963, according to assessment records. Mature vegetation exists on the property including one large mature tree in the front yard.

The rear portion of the Subject Lands are within TRCA's Regulated Area, as it is within close proximity to a valley corridor associated with the Don River Watershed.

#### Proposal

The Applicant is proposing to construct a new two-storey detached dwelling with a gross floor area of 499.30 m<sup>2</sup> (5,374.42 ft<sup>2</sup>), as shown in Appendix "B".

#### **Official Plan and Zoning**

# Official Plan 2014 (partially approved on November 24/17, and updated on April 9/18)

The Subject Lands are designated "Residential Low Rise", which permits low rise housing forms including single detached dwellings. Section 8.2.3.5 of the Official Plan outlines development criteria for the "Residential Low Rise" designation with respect to height, massing and setbacks. This criteria is established to ensure that the development is appropriate for the site and generally consistent with the zoning requirements for adjacent properties and properties along the same street. In considering applications for development approval in a "Residential Low Rise" area, which includes variances, infill development is required to meet the general intent of these development criteria. Regard shall also be had for retention of existing trees and vegetation, the width of proposed garages and driveways. Planning staff have had regard for the requirements of the infill development criteria in the preparation of the comments provided below.

#### Zoning By-Law 2237 as amended

The Subject Lands are zoned "Second Density Single Family Residential (R2)" under By-law 2237, as amended, which permits a single detached dwelling. The proposed development does not comply with the By-law requirements with respect to the window well encroachment.

#### Residential Infill Zoning By-law 101-90

The Subject Lands are also subject to the Residential Infill Zoning By-law 101-90. The intent of this By-law is to ensure the built form of new residential construction will maintain the character of existing neighbourhoods. It specifies development standards for building depth, garage projection, garage width, net floor area ratio, height, yard setbacks and number of storeys. The proposed development does not comply with the infill By-law requirements with respect to maximum building height, and gross floor area.

#### Zoning Preliminary Review (ZPR) Undertaken

The Applicant completed a Zoning Preliminary Review (ZPR) to confirm the <u>initial</u> variances required for the proposed development. The Applicant submitted revised drawings on May 16, 2023. The Applicant has <u>not</u> conducted a subsequent Zoning Preliminary Review for the revised drawings. Consequently, it is the owner's responsibility to ensure that the application has accurately identified all the variances to the Zoning By-law required for the proposed development. If the variance request in this application contains errors, or if the need for additional variances is identified during the Building Permit review process, further variance application(s) may be required to address the non-compliance.

### COMMENTS

The *Planning Act* states that four tests must be met in order for a variance to be granted by the Committee of Adjustment:

- a) The variance must be minor in nature;
- b) The variance must be desirable, in the opinion of the Committee of Adjustment, for the appropriate development or use of land, building or structure;
- c) The general intent and purpose of the Zoning By-law must be maintained; and
- d) The general intent and purpose of the Official Plan must be maintained.

#### Increase Maximum Building Height Variance

The Applicant is requesting relief to permit a maximum building height of 8.50 metres (27.89 feet), whereas the By-law permits a maximum building height of 8.0 metres (26.25 feet). This represents an increase of 0.50 metres (1.64 feet).

Staff are of the opinion that the proposed maximum building height is minor in nature, will have limited impact the streetscape and therefore have no concern with the requested variance.

#### Increased Maximum Floor Area Ratio Variance

The Applicant is requesting relief to permit a floor area ratio of 55.0 percent, whereas the By-law permits a maximum floor area ratio of 50 percent. The variance will facilitate the construction of a two-storey detached dwelling with a floor area of 499.30 m<sup>2</sup> (5,374.42 ft<sup>2</sup>), whereas the By-law permits a dwelling with a maximum floor area of 453.50 m<sup>2</sup> (4,881.43 ft<sup>2</sup>). This represents an increase of approximately 45.80 m<sup>2</sup> (492.99 ft<sup>2</sup>), above what is permitted by the By-law.

Floor Area Ratio is a measure of the interior square footage of the dwelling as a percentage of the net lot area however; it is not a definitive measure of the mass of the dwelling. The building layout meets most other zoning provisions that establish the prescribed building envelope, which ensures the proposed dwelling will be in keeping with the intended scale of residential infill developments for the neighbourhood.

Staff are of the opinion that the proposed maximum floor area ratio is compatible with development on the street, have no concern with the requested variance and that the proposed dwelling is generally consistent with what the By-law permits.

#### Increased Maximum Window Well Encroachment Variance

The Applicant is requesting a maximum window well encroachment of 56 inches, whereas the By-law permits a maximum window well encroachment of 18 inches into the required front yard setback.

Staff are of the opinion that the proposed maximum window well encroachment is minor in nature, and will provide an appropriate open space width and therefore have no concern with the requested variance.

#### Tree Protection and Compensation

As noted previously, the Subject Lands contain mature vegetation and large mature trees. During the review of the application, the City's Tree Preservation Technician indicated concern with potential injury to the mature neighbouring trees at 4 Elspeth Place. Staff recommend that the tree related conditions, as outlined in Appendix "C", be adopted by the Committee to ensure the Applicant installs the appropriate tree protection barriers, if necessary. Staff note the Applicant is required to apply for and obtain a tree permit from the City for any proposed injury to, or removal of any trees that have a diameter at breast height (DBH) of 20.0 cm (7.87 in) or more on the subject property or neighbouring properties. Further mitigation through these processes may also be required to ensure the protection of certain trees is achieved.

### TRCA Comments

Toronto and Region Conservation Authority (TRCA) provided comments via email dated April 24, 2023 indicating that they have no objections to the proposed consent application subject to conditions as detailed in Appendix "D".

### PUBLIC INPUT SUMMARY

No written submissions were received as of May 24, 2023. It is noted that additional information may be received after the writing of the report, and the Secretary-Treasurer will provide information on this at the meeting.

### CONCLUSION

Planning Staff have reviewed the application with respect to Section 45(1) of the *Planning Act*, R.S.O. 1990, c. P.13, as amended, and are of the opinion that the request variances meet the four tests of the *Planning Act* and have no objection. Staff recommend that the Committee consider public input in reaching a decision.

The onus is ultimately on the Applicant to demonstrate why they should be granted relief from the requirements of the zoning by-law, and how they satisfy the tests of the *Planning Act* required for the granting of minor variances.

Please refer to Appendix "C" for conditions to be attached to any approval of this application.

PREPARED BY:

Mohannad

Hussnain Mohammad, Planner 1, Zoning and Special Projects

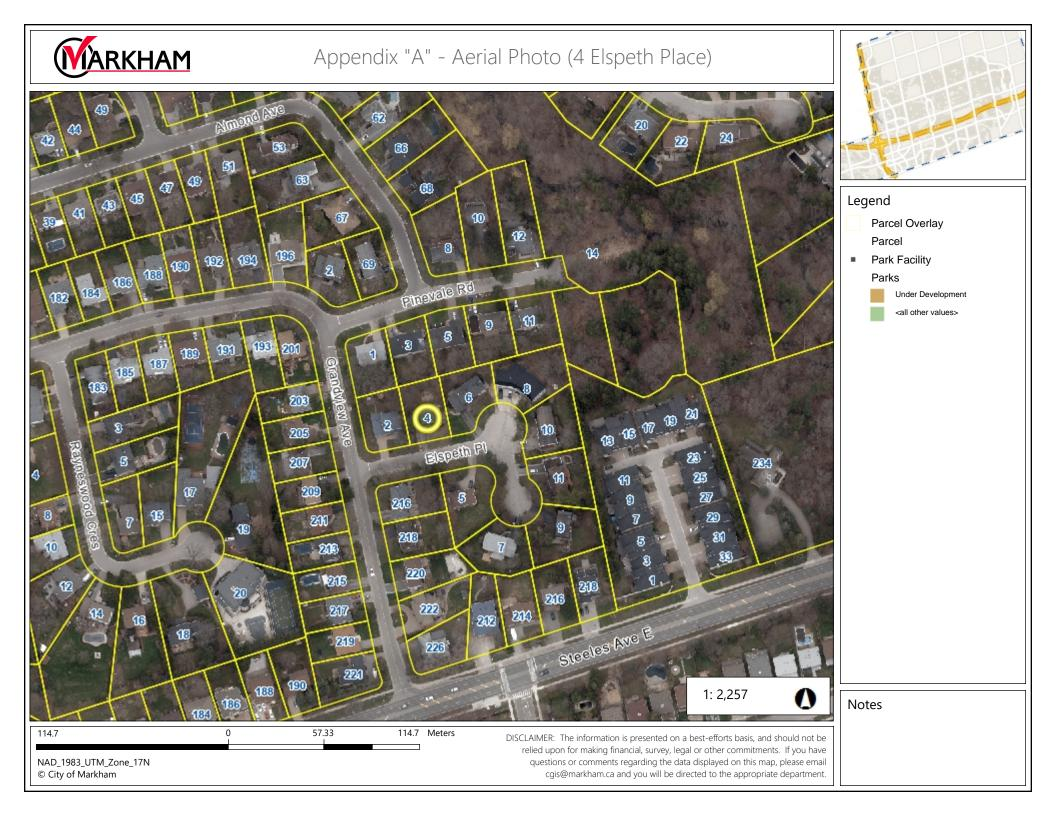
**REVIEWED BY:** 

Auck Conto

Rick Cefaratti, MCIP RPP, Senior Planner II, West District

### **APPENDICES**

Appendix "A" – Aerial Context Photo Appendix "B" – Plans Appendix "C" – A/47/23 Conditions of Approval Appendix "D" – TRCA Comments



Sheet		Sheet Issue	•	Current	
Number	Sheet Name	Date	Sheet	Revision	
A-000	Sheet list	10/11/20	Zoning		
A-001	Project Data	10/11/20	Zoning		
A-002	Survey	10/11/20	Zoning		
A-003	Siteplan	10/11/20	Zoning		
A-004	Landscape	10/11/20	Zoning		
A-112	Basement	10/11/20	Zoning	1	11/10/2020
A-113	First Floor	10/11/20	Zoning		
A-115	Second Floor	10/11/20	Zoning		
A-118	Roof Plan	10/11/20	Zoning		
A-121	East Elevation	10/11/20	Zoning		
A-122	West Elevation	10/11/20	Zoning		
A-123	South Elevation	10/11/20	Zoning		
A-124	North Elevation	10/11/20	Zoning		
A-131	Section	10/11/20	Zoning		
A-132	Section	11/12/22	Zoning		
A-133	Section	11/12/22	Zoning		
A-134	Section	11/12/22	Zoning		
A-135	Section	11/12/22	Zoning		
A-T-000	Sheet list	10/11/20	Zoning Tabloid		
A-T-001	Project Data	10/11/20	Zoning Tabloid		
A-T-002	Survey	10/11/20	Zoning Tabloid		
A-T-004	Landscape	10/11/20	Zoning Tabloid		

Zoning packaage sheet list

		File: 23.116638.000.00.MNV   Date: 05/26/28   MM/DDPYP
heet list	Current Revision Date	
		topdot architects
		www.topdot.ca         Do not scale drawings. The contractor shall check and verify all dimensions and report any errors or omissions to the architect before commencing or proceeding with any work. All drawings remain the property of the architect.         No.:       Date:         Revision:
		Elspeth Residence         ISSUED FOR A-000         2023-05-10 10:13:34 AM       Project No.: 0043220921         Project Status:       Zoning Application       Drawing No.:         Sheet list       A-000         Scale:       Date: 10/11/20       A-000         Drawn By:       Checked By: Checker       Author

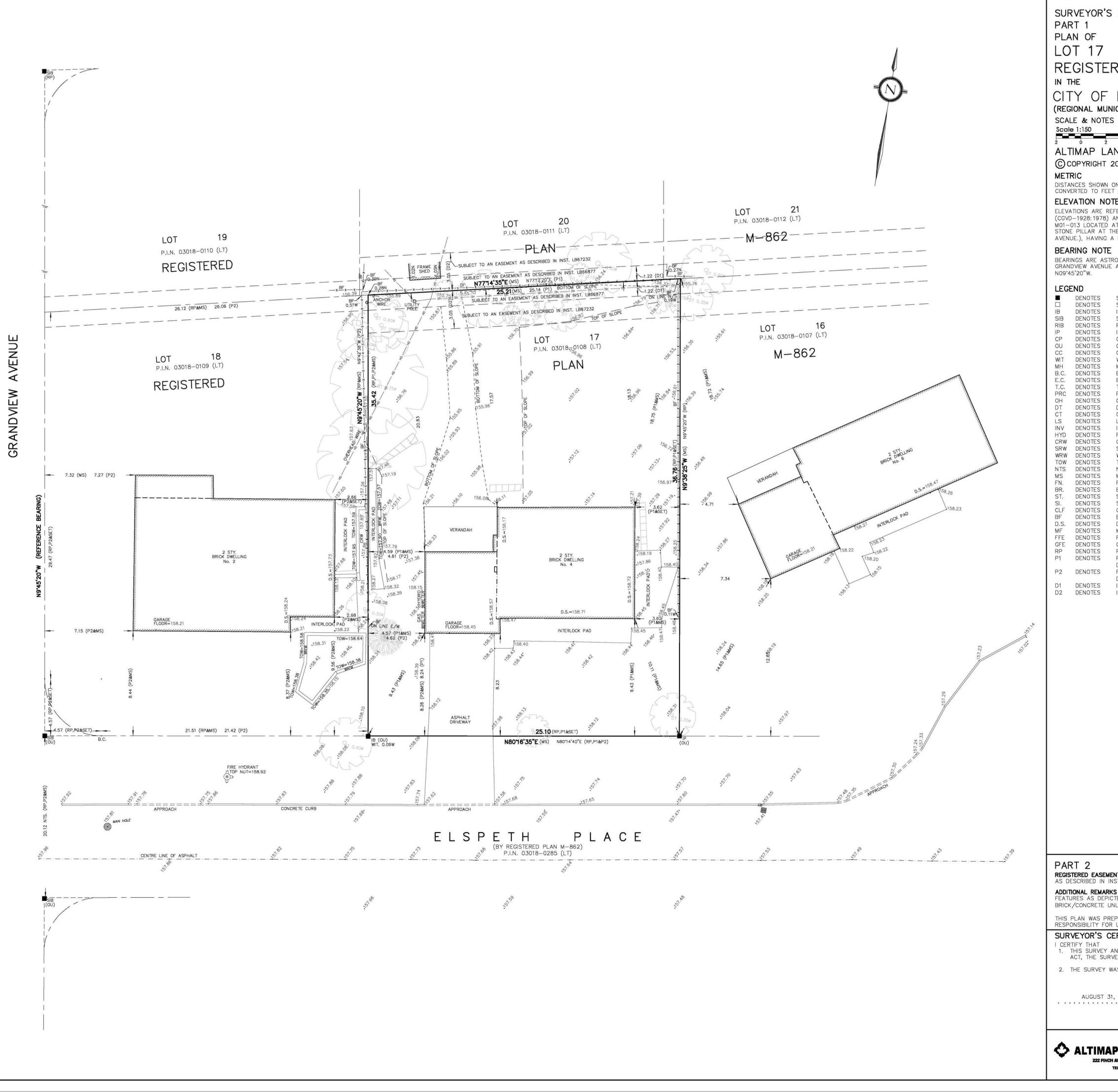
		Zoning			
Key Name	By-law	Design		Comments	
1- Lot Area	907.157m2	907.157m2			
2-Front Setback	27'	27'			
3- Side Setback	1.8m	2.963m			
4- Side Setback	1.8m	3.022m			
5- Rear Setback	30'	30'			
6- Building Height flat roof	8 m	8.5 m			
7- Building Height	9.8 m				
8- Lot coverage Index	33 %	33%			
9- GFA	453.5	499.3 m2	55%		
10- Front yard Area		214.3 m2			
11- Front Yrd Soft Landscape	40%	104.5 m2	48.7%		
12- Backyard Area		278			
13- Backyard Sof tlandscape		169	60.7%		
14- Lot dimensions	25.1 x 36.76		Irregulare		
15- Parking	1	2 Garage			
16-Lot Coverage m2	299.361 m2	295.9 m2			
17- Min Lot area	905.8	907.157			
18- Net Area	1.357				
19- Maximum floor area	453.5785		4876 sq.ft.		
20- Zoning	R2				
21- Building Depth	16.8 m	16.76m			
22- Maximum Garage width		6 m			
23-Parking driwway witdh		7.5 m			
24-Maximum storeys	2	2			

GFA Calculation: First floor including Garage = 281.1 m2 Second Floor Excluding voids= 218.2 m2

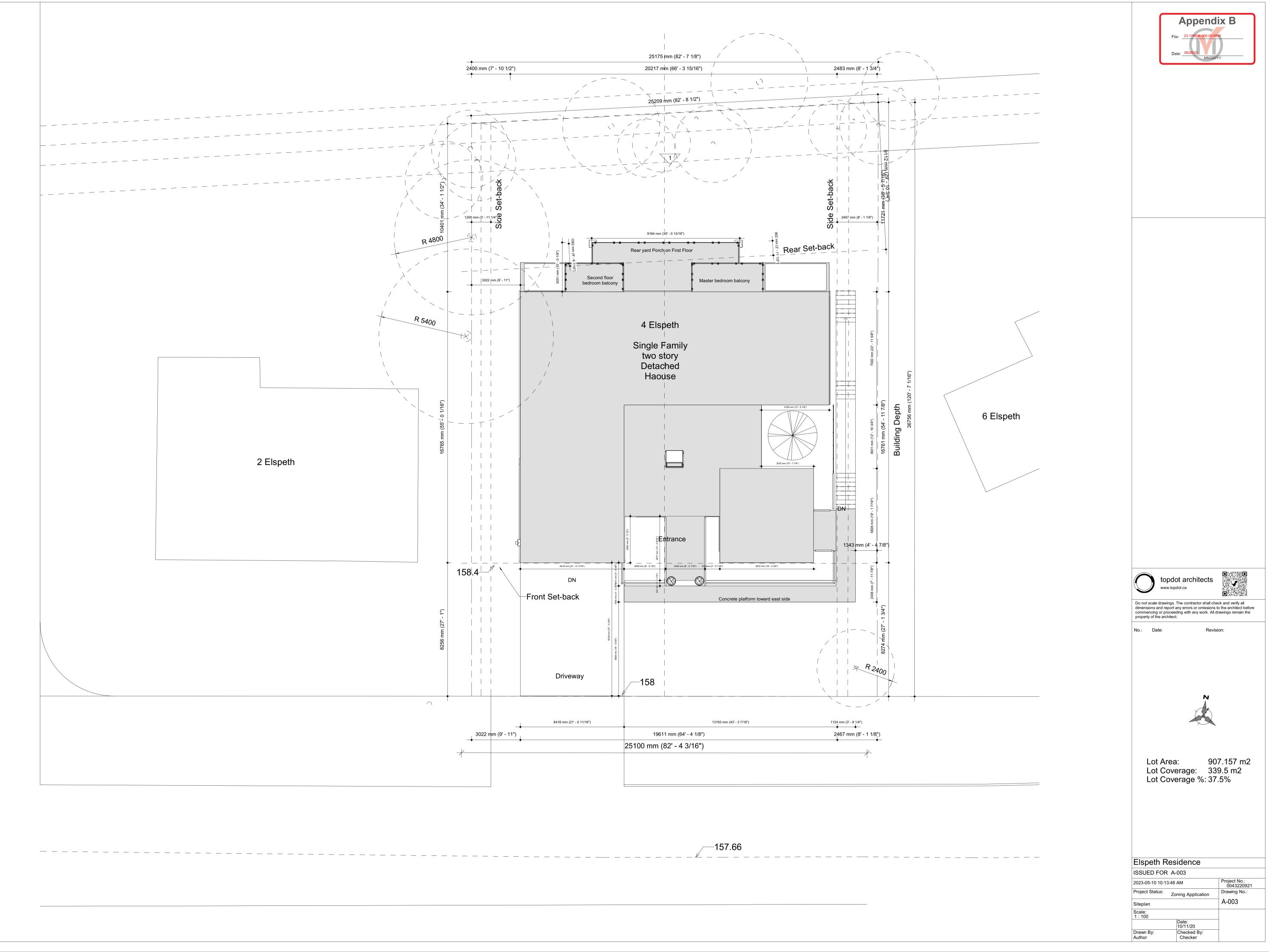
Total = 499.3 m2

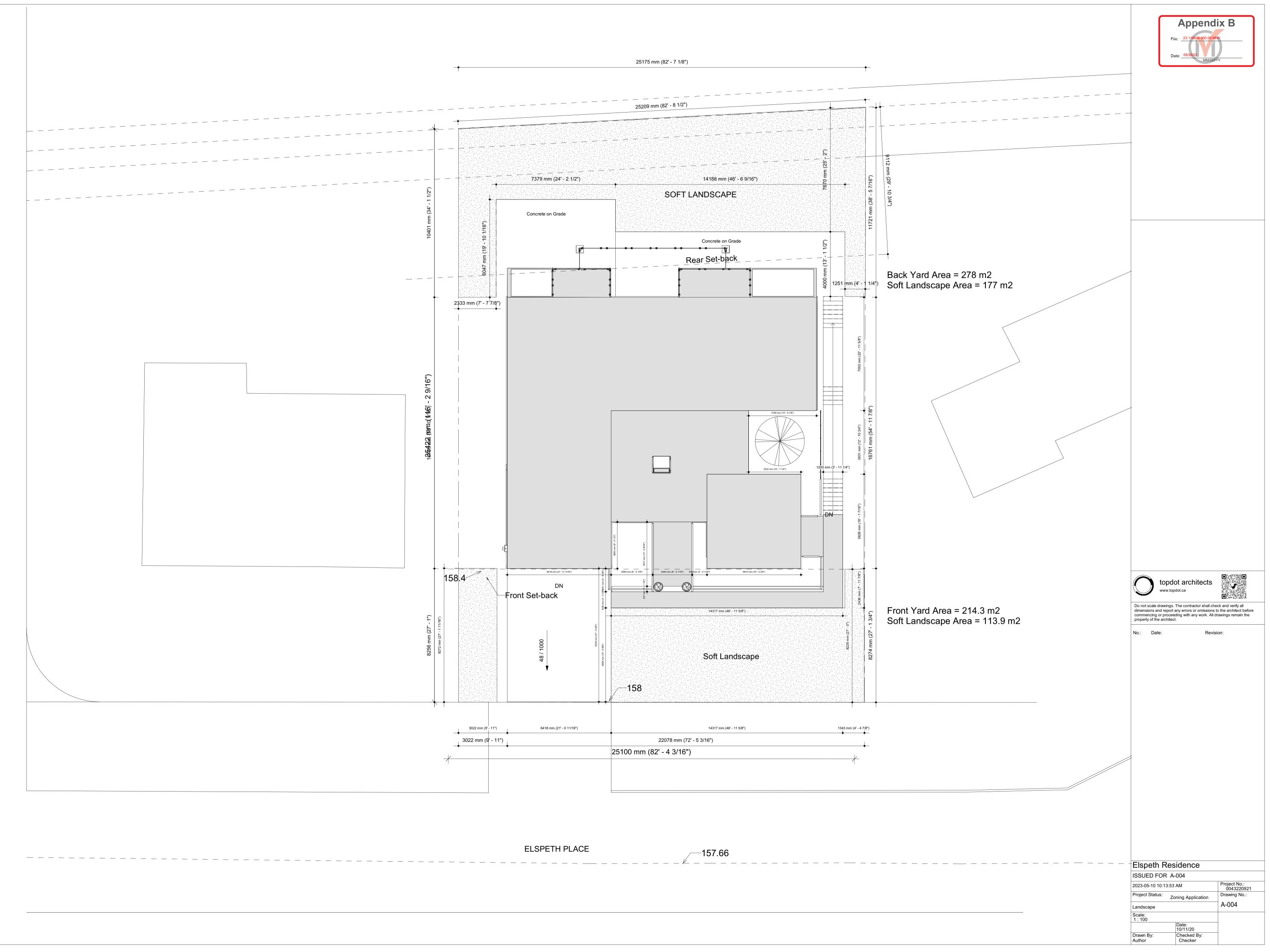
Voids= 48 m2

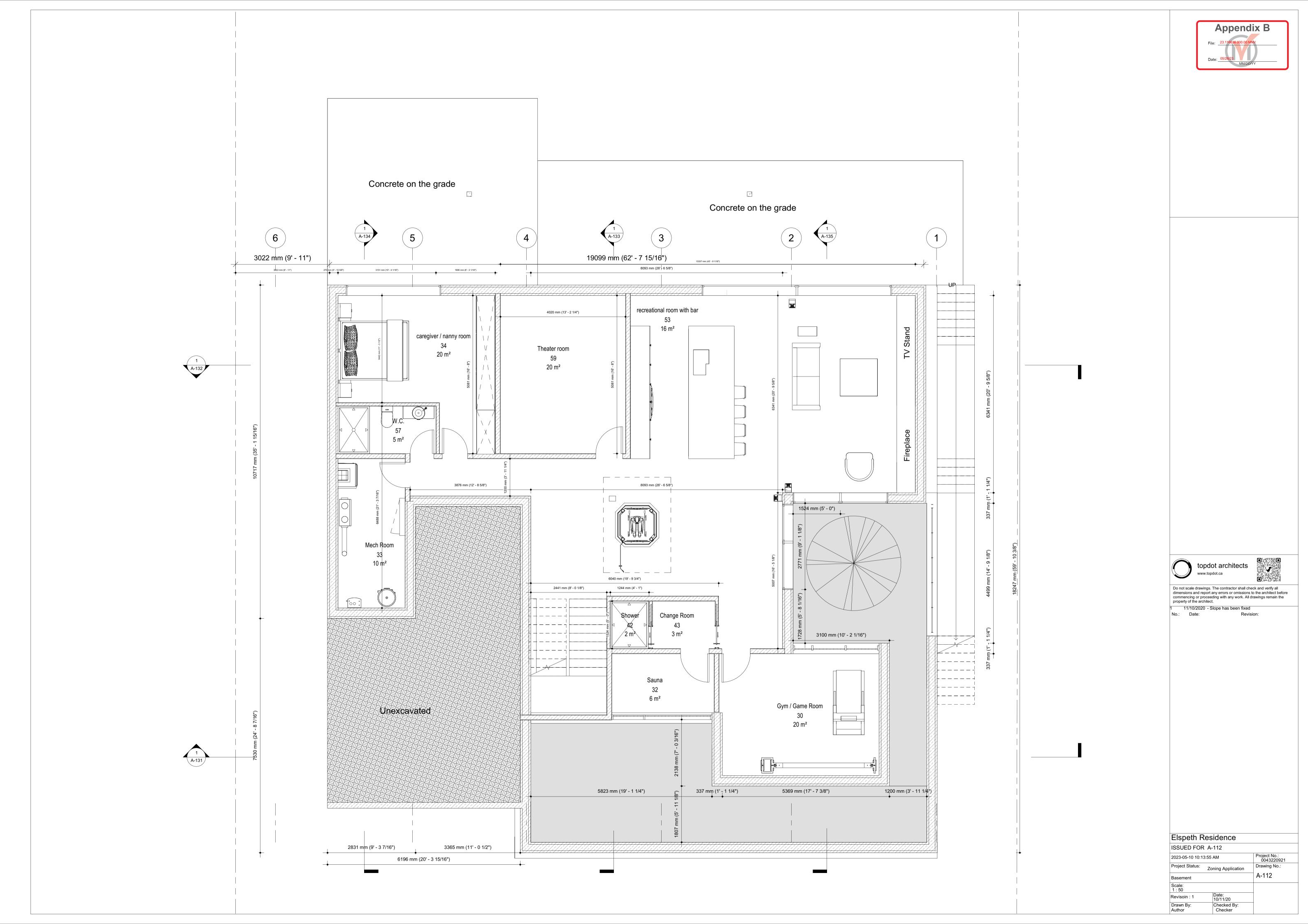
	$\square$	Append	lix B
	File	e: 23.116638.000.00.M	NV
	Da	ite: 05/26/23	NY.
	_		
	topdo	ot architects	
C	topdo www.topd	ot architects	
limensions a commencing	www.topo drawings. nd report a or proceed	dot.ca The contractor shall ch any errors or omissions ding with any work. All	to the architect before
limensions a commencing property of the	www.top drawings. nd report a or proceed e architect	dot.ca The contractor shall ch any errors or omissions ding with any work. All d	to the architect before drawings remain the
limensions a commencing property of the	www.top drawings. nd report a or proceed e architect	dot.ca The contractor shall ch any errors or omissions ding with any work. All	to the architect before drawings remain the
limensions a commencing property of the	www.top drawings. nd report a or proceed e architect	dot.ca The contractor shall ch any errors or omissions ding with any work. All d	to the architect before drawings remain the
limensions a commencing property of the	www.top drawings. nd report a or proceed e architect	dot.ca The contractor shall ch any errors or omissions ding with any work. All d	to the architect before drawings remain the
limensions a commencing property of the	www.top drawings. nd report a or proceed e architect	dot.ca The contractor shall ch any errors or omissions ding with any work. All d	to the architect before drawings remain the
limensions a commencing property of the	www.top drawings. nd report a or proceed e architect	dot.ca The contractor shall ch any errors or omissions ding with any work. All d	to the architect before drawings remain the
limensions a commencing property of th	www.top drawings. nd report a or proceed e architect	dot.ca The contractor shall ch any errors or omissions ding with any work. All d	to the architect before drawings remain the
limensions a commencing property of the	www.top drawings. nd report a or proceed e architect	dot.ca The contractor shall ch any errors or omissions ding with any work. All d	to the architect before drawings remain the
limensions a commencing property of th	www.top drawings. nd report a or proceed e architect	dot.ca The contractor shall ch any errors or omissions ding with any work. All d	to the architect before drawings remain the
limensions a commencing property of th	www.top drawings. nd report a or proceed e architect	dot.ca The contractor shall ch any errors or omissions ding with any work. All d	to the architect before drawings remain the
limensions a commencing property of th	www.top drawings. nd report a or proceed e architect	dot.ca The contractor shall ch any errors or omissions ding with any work. All d	to the architect before drawings remain the
limensions a commencing property of th	www.top drawings. nd report a or proceed e architect	dot.ca The contractor shall ch any errors or omissions ding with any work. All d	to the architect before drawings remain the
limensions a commencing property of th	www.top drawings. nd report a or proceed e architect	dot.ca The contractor shall ch any errors or omissions ding with any work. All d	to the architect before drawings remain the
limensions a commencing property of th	www.top drawings. nd report a or proceed e architect	dot.ca The contractor shall ch any errors or omissions ding with any work. All d	to the architect before drawings remain the
limensions a commencing property of th	www.top drawings. nd report a or proceed e architect	dot.ca The contractor shall ch any errors or omissions ding with any work. All d	to the architect before drawings remain the
limensions a commencing property of th	www.top drawings. nd report a or proceed e architect	dot.ca The contractor shall ch any errors or omissions ding with any work. All d	to the architect before drawings remain the
limensions a commencing property of the co.: Dat	www.top drawings. nd report a or proceed e architect te:	dot.ca The contractor shall ch any errors or omissions ding with any work. All d	to the architect before drawings remain the
limensions a commencing property of th o.: Dat Elspeth SSUED F	www.top drawings. nd report a or proceed e architect te: Te: Te: Te: Te: Te:	dot.ca The contractor shall ch any errors or omissions ding with any work. All of Revis	Project No.:
limensions a commencing property of th co.: Dat	www.top drawings. nd report a or proceed e architect te: Te: Te: To Res OR A- 10:13:34	dot.ca The contractor shall ch any errors or omissions ding with any work. All of Revis	to the architect before drawings remain the
limensions a commencing property of th o.: Dat Dat SUED F D23-05-10 - roject Statu	www.top drawings. nd report a or proceed e architect te: TRES OR A- 10:13:34 JS: Zo	dot.ca The contractor shall ch any errors or omissions ding with any work. All of The contractor shall ch any errors or omissions The contractor shall ch any error shal	Project No.: 0043220921
Iimensions a commencing property of th o.: Dat SSUED F D23-05-10 - roject Statu	www.top drawings. nd report a or proceed e architect te: TRES OR A- 10:13:34 JS: Zo	dot.ca The contractor shall ch any errors or omissions ding with any work. All o Revis Revis idence 001 AM ning Application Date:	Project No.:         Drawing No.:
limensions a commencing property of th o.: Dat Dat SUED F D23-05-10 - roject Statu	www.top drawings. nd report a or proceed e architect te: TRES OR A- 10:13:34 JS: Zo	dot.ca The contractor shall ch any errors or omissions ding with any work. All of Revis idence 001 AM ning Application	Project No.:         Drawing No.:



REAL PROPERTY REPORT			File	<b>Append</b> 23.116638.000.00.MM	
RED PLAN M-862			Dat	te: 05/26/23 MM/DDA	γ
MARKHAM CIPALITY OF YORK)					
4 6 8 10 METRES					
ND SURVEYORS INC.					
N THIS PLAN ARE IN METRES AND CAN BE BY DIVIDING BY 0.3048 E					
- ERRED TO THE CANADIAN GEODETIC VERTIC ND ARE DERIVED FROM CITY OF MARKHAM I (BRASS TABLET SET HORIZONTALLY IN EA E NORTH WEST CORNER OF THE INTERSECTI PUBLISHED ELEVATION OF 172.549 METERS.	BENCHMARK No. AST FACE OF ION OF STEELED				
DNOMIC AND ARE REFERRED TO THE EASTER AS SHOWN ON REGISTERED PLAN M-862 H					
SURVEY MONUMENT FOUND SURVEY MONUMENT PLANTED IRON BAR STANDARD IRON BAR ROUND IRON BAR ROUND IRON BAR IRON PIPE CONCRETE PIN ORIGIN UNKNOWN CUT CROSS WITNESS MANHOLE BEGINNING OF CURVE END OF CURVE POINT OF REVERSE CURVE OVERHEAD UTILITY CABLES DECIDUOUS TREE CONIFEROUS TREE LIGHT STANDARD INVERT ELEVATION FIRE HYDRANT CONCRETE RETAINING WALL STONE RETAINING WALL STONE RETAINING WALL TOP OF WALL ELEVATION NOT TO SCALE MEASURED FOUNDATION BRICK STUCCO SIDING CHAIN LINK FENCE BOARD FENCE DOOR SILL ELEVATION METAL FENCE FINISHED FLOOR ELEVATION REGISTERED PLAN M-862 PLAN BY J. S. LEITCH, O.L.S. DATED NOVEMBER 22, 1962 PLAN BY DIEGO FAZIO LTD., O.L.S. DATED APRIL 02, 1997 INSTRUMENT NO. LB67232					
		-		ot architects	
			Do not scale drawings.		ck and verify all
			dimensions and report a commencing or proceed property of the architect. No.: Date:	ling with any work. All d	rawings remain the
	SSOCIATION OF ONTARIO LAND SURVEYORS PLAN SUBMISSION FORM 2199740 WILLESS IT IS NOT VALID UNLESS IT IS AN EMBOSSED ORIGINAL COPY ISSUED BY THE SURVEYOR In accordance with Regulation 1026, Section 29(3)				
<b>ITS/RIGHTS-OF-WAY</b> – SUBJECT TO AN EASTRUMENT No. LB66877 AND LB67232. MAKE NOTE OF THE LOCATION OF FENC ED ON THE FACE OF THIS PLAN. BUILDING LESS OTHERWISE NOTED	CES AND PHYSICAL				
PARED FOR AMIR FARD AND THE UNDERSIGN USE BY OTHER PARTIES.	NED ASSUMES NO				
RTIFICATE ND PLAN ARE CORRECT AND IN ACCORDANC EYORS ACT AND THE REGULATIONS MADE, JU AS COMPLETED ON AUGUST 29, 2022.	CE, WITH THE SURVEYS NDER THEM.				
2022 GUIDO V. ONTARIO LAN	CONSOLI ID SURVEYOR		Elspeth Res ISSUED FOR A 2023-05-10 10:13:47 / Project Status:	002 АМ	Project No.: 0043220921
	DWN BY: SM	-	Survey	ning Application	Drawing No.: A-002
LAND SURVEYORS INC. WE W, UNIT 212, TORONTO, ON M2R 1M6	CHK BY: GVC			Date: 10/11/20	_
EL 416 990 3001 IN FO@ALTIMAR.CA	JOB No. : 22–2487	-		Checked By: Checker	

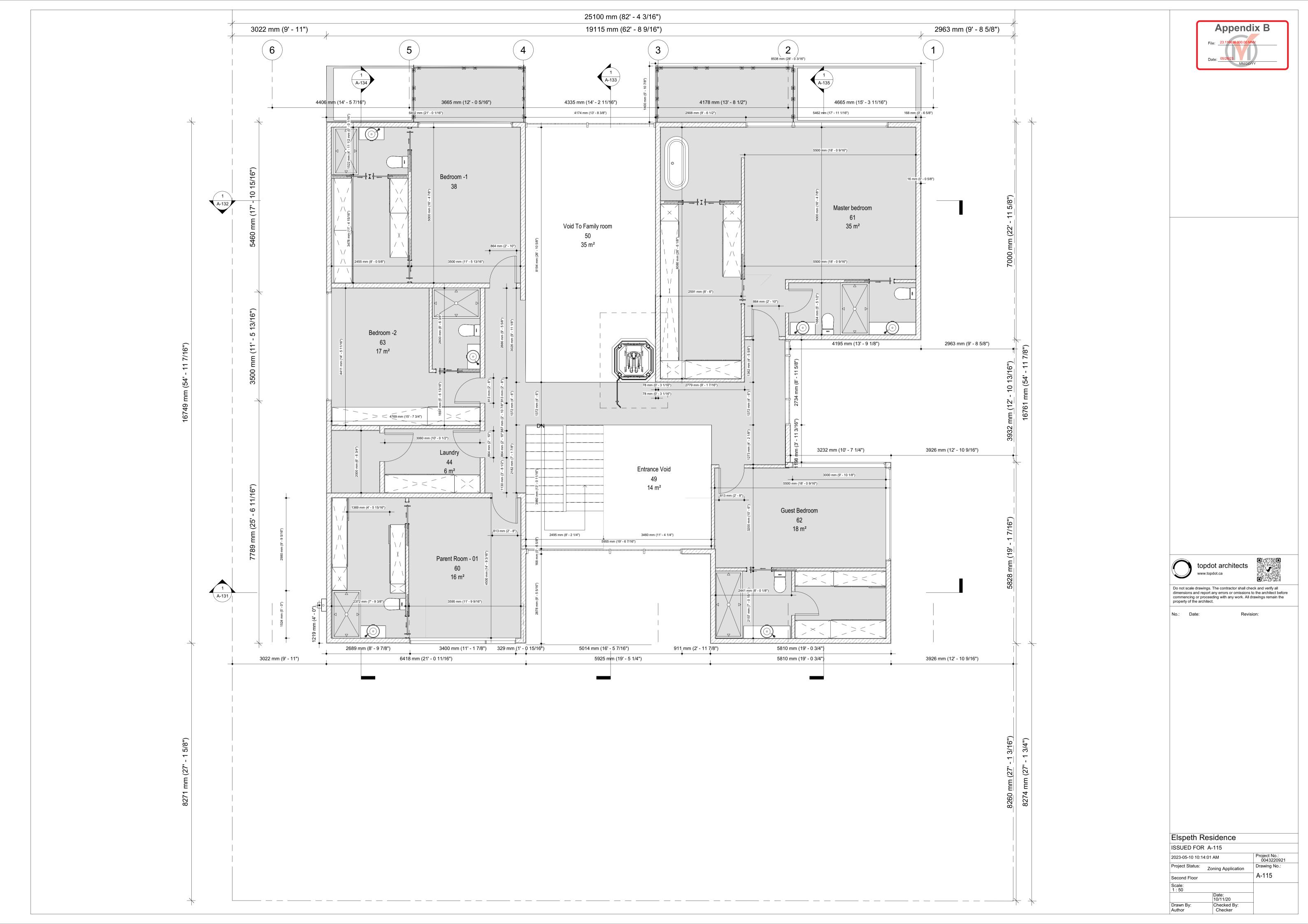


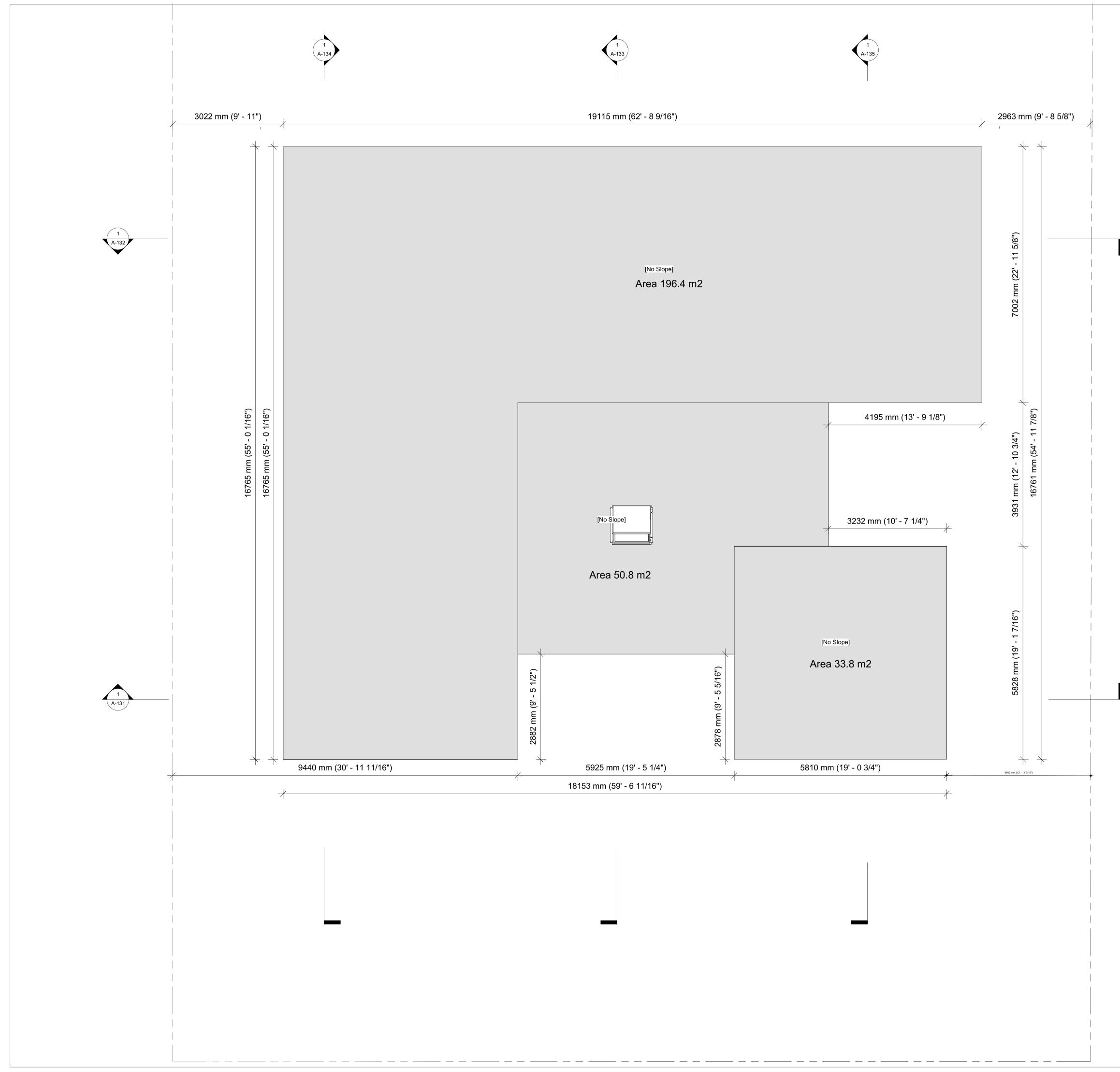




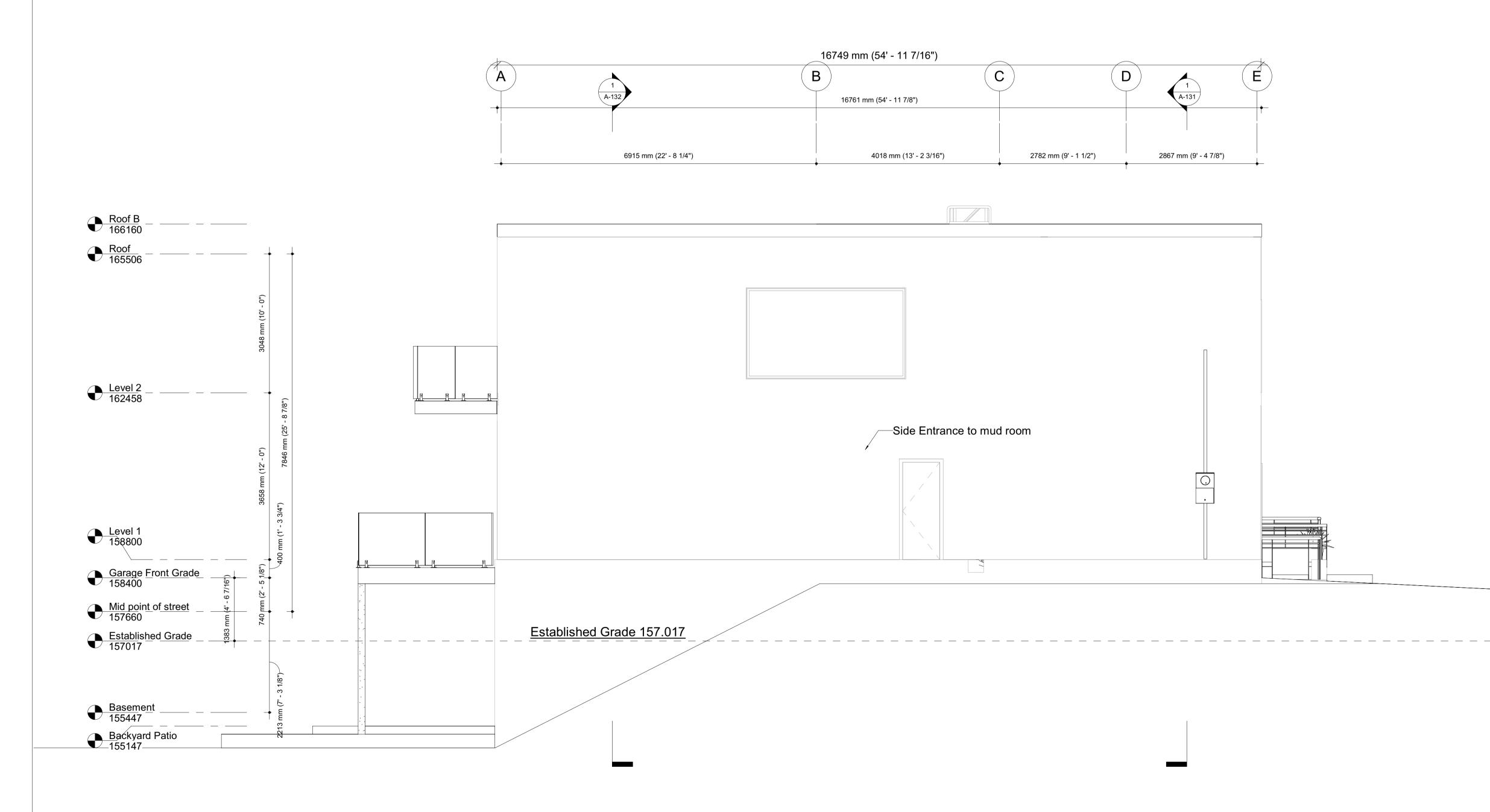



+ + + 	Appendix B         File:       23.116638.000.00.MNV         Date:       05/26/23         MM/DD/YY
6")	
/8") <u>+</u>	
	Do not scale drawings. The contractor shall check and verify all dimensions and report any errors or omissions to the architect before commencing or proceeding with any work. All drawings remain the property of the architect.         No.:       Date:       Revision:
+ +   	
8274 mm (27' - 1 3/4")	
8274	Elspeth Residence ISSUED FOR A-113 2023-05-10 10:13:58 AM Project No.: 0043220921 Designt Status: Design No.:
	Project Status:     Zoning Application     Drawing No.:       First Floor     A-113       Scale:     1:50       1:50     Date:       10/11/20       Drawn By:     Checked By:       Author     Checker

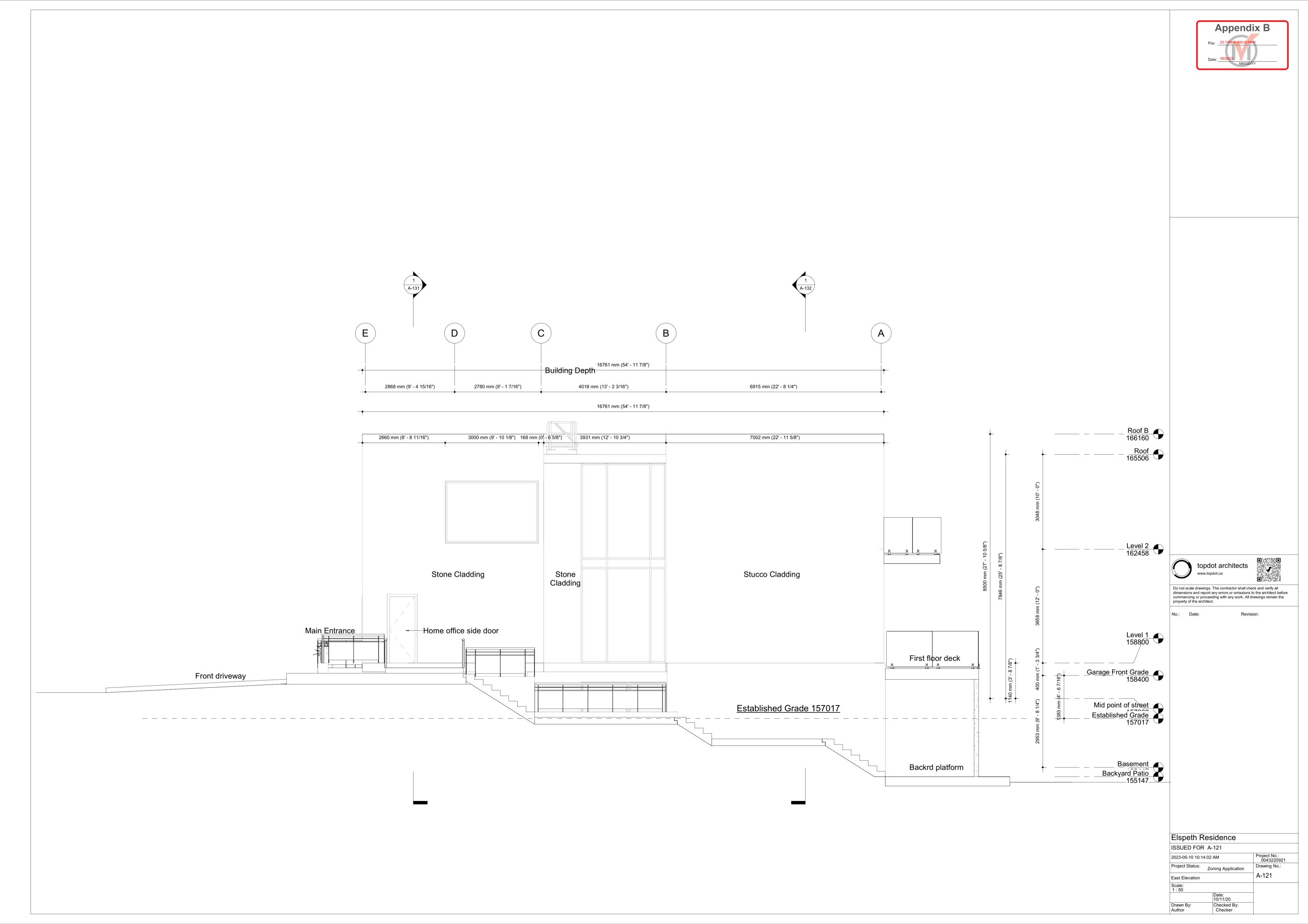


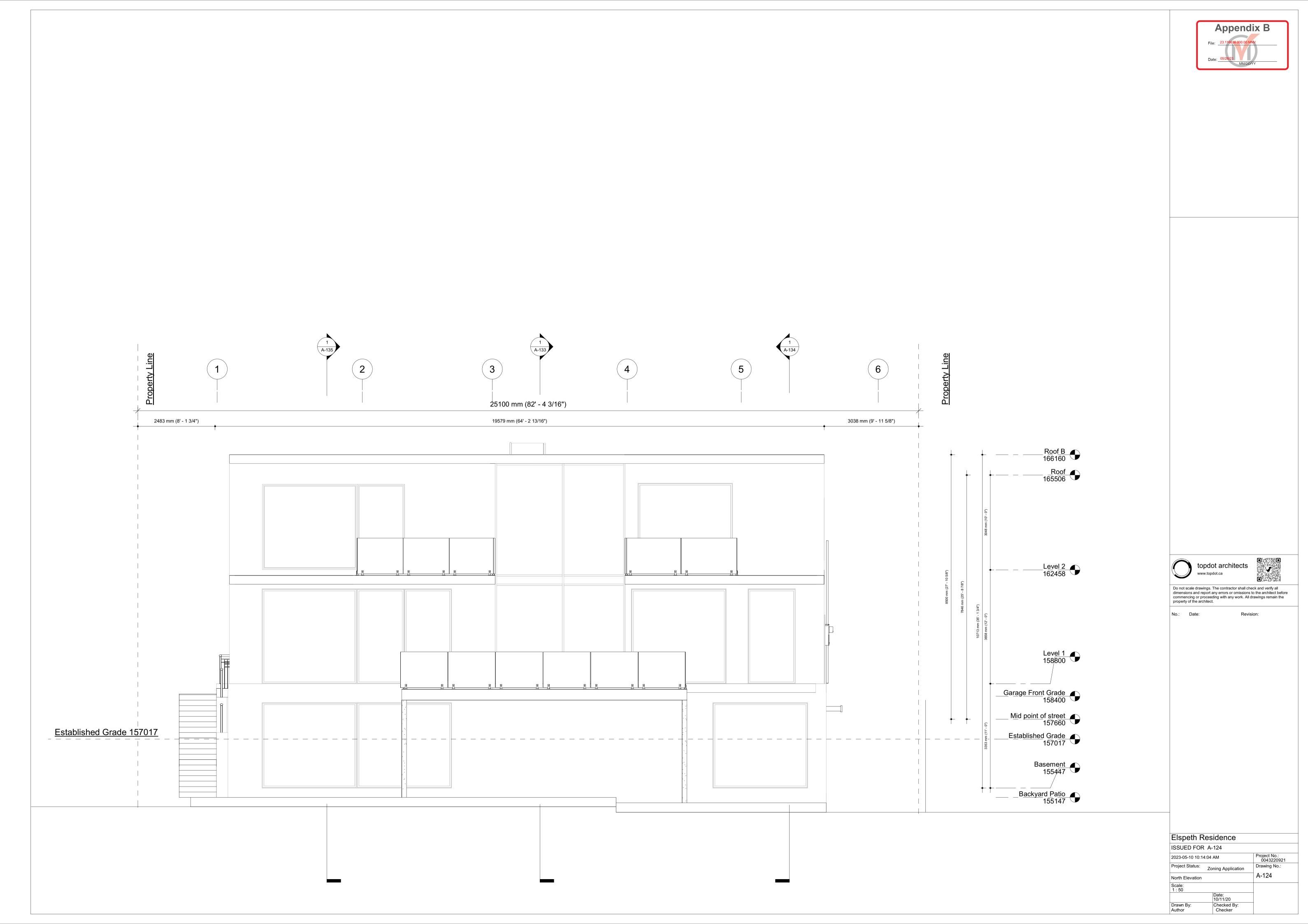


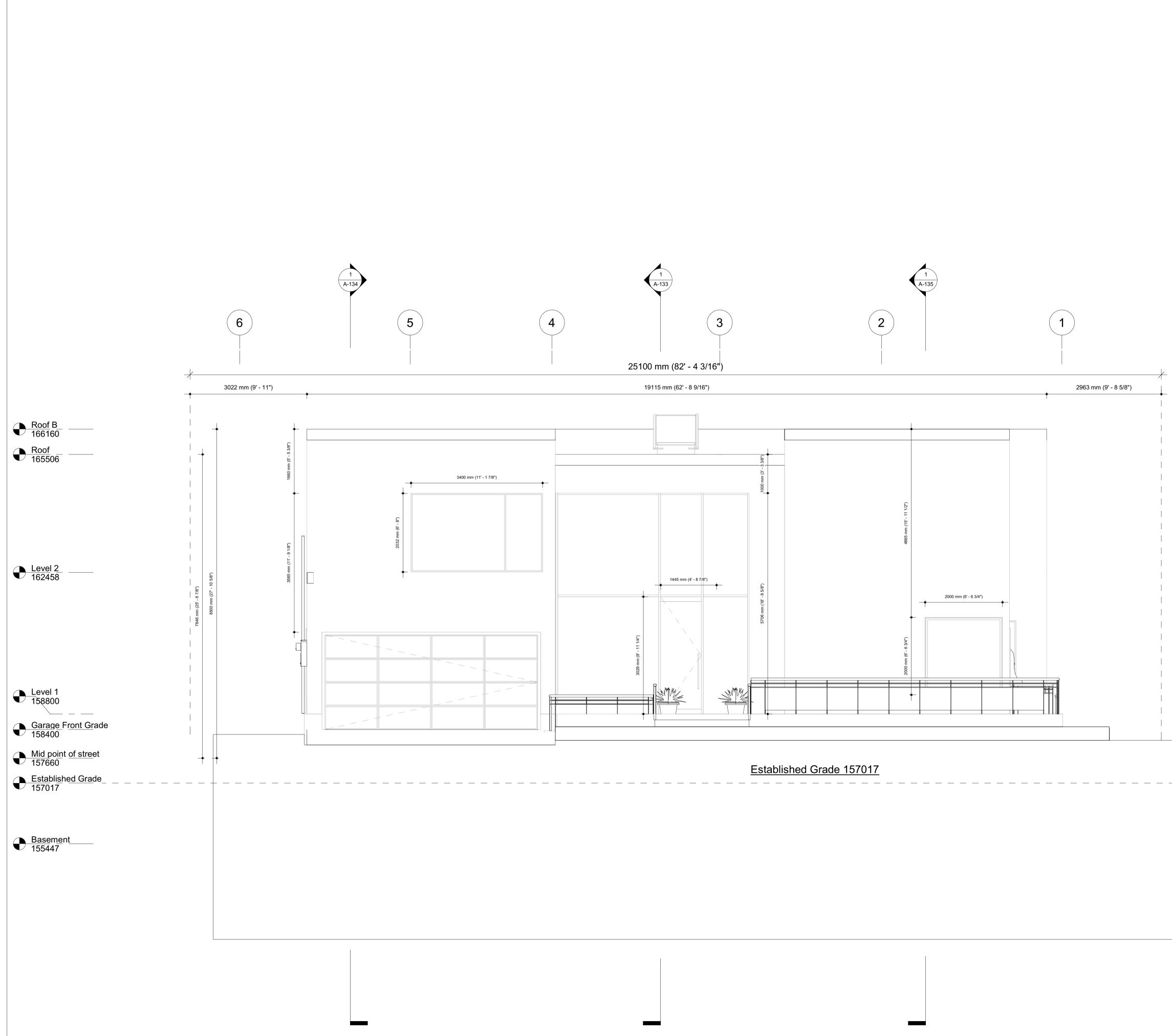
	$\square$	Appe	ndi	хB	
	Fil				
	Da	ate: 05/26/23			
		Λ	/M/DD/YY	ſ	
					P
	topda	ot archited	cts		
	www.top	dot.ca The contractor sł	hall chec	k and verify all	
imensions ar	www.top drawings.		nall check	the architect b	before
imensions an ommencing roperty of the	www.top drawings. nd report a or procee e architec	dot.ca The contractor sl any errors or omis ding with any wor t.	nall check	the architect b awings remain	before
limensions an commencing property of the	www.top drawings. nd report a or procee e architec	dot.ca The contractor sl any errors or omis ding with any wor t.	nall check ssions to rk. All dra	the architect b awings remain	before
limensions an commencing property of the	www.top drawings. nd report a or procee e architec	dot.ca The contractor sl any errors or omis ding with any wor t.	nall check ssions to rk. All dra	the architect b awings remain	before
limensions an commencing property of the	www.top drawings. nd report a or procee e architec	dot.ca The contractor sl any errors or omis ding with any wor t.	nall check ssions to rk. All dra	the architect b awings remain	before
limensions an commencing property of the	www.top drawings. nd report a or procee e architec	dot.ca The contractor sl any errors or omis ding with any wor t.	nall check ssions to rk. All dra	the architect b awings remain	before
limensions an commencing property of the	www.top drawings. nd report a or procee e architec	dot.ca The contractor sl any errors or omis ding with any wor t.	nall check ssions to rk. All dra	the architect b awings remain	before
limensions an commencing property of the	www.top drawings. nd report a or procee e architec	dot.ca The contractor sl any errors or omis ding with any wor t.	nall check ssions to rk. All dra	the architect b awings remain	before
limensions an commencing property of the	www.top drawings. nd report a or procee e architec	dot.ca The contractor sl any errors or omis ding with any wor t.	nall check ssions to rk. All dra	the architect b awings remain	before
limensions an commencing property of the	www.top drawings. nd report a or procee e architec	dot.ca The contractor sl any errors or omis ding with any wor t.	nall check ssions to rk. All dra	the architect b awings remain	pefore
limensions an commencing property of the	www.top drawings. nd report a or procee e architec	dot.ca The contractor sl any errors or omis ding with any wor t.	nall check ssions to rk. All dra	the architect b awings remain	pefore
limensions an commencing property of the	www.top drawings. nd report a or procee e architec	dot.ca The contractor sl any errors or omis ding with any wor t.	nall check ssions to rk. All dra	the architect b awings remain	pefore
limensions an commencing property of the	www.top drawings. nd report a or procee e architec	dot.ca The contractor sl any errors or omis ding with any wor t.	nall check ssions to rk. All dra	the architect b awings remain	pefore
limensions an commencing property of the	www.top drawings. nd report a or procee e architec	dot.ca The contractor sl any errors or omis ding with any wor t.	nall check ssions to rk. All dra	the architect b awings remain	pefore
limensions an commencing property of the	www.top drawings. nd report a or procee e architec	dot.ca The contractor sl any errors or omis ding with any wor t.	nall check ssions to rk. All dra	the architect b awings remain	pefore
limensions an commencing property of the	www.top drawings. nd report a or procee e architec	dot.ca The contractor sl any errors or omis ding with any wor t.	nall check ssions to rk. All dra	the architect b awings remain	pefore
limensions ar commencing property of the o.: Dat	www.top drawings. nd report a or procee e architect e:	dot.ca The contractor sl any errors or omis ding with any wor t.	nall check ssions to rk. All dra	the architect b awings remain	pefore
limensions ar commencing property of the o.: Dat	www.top drawings. nd report a or procee e architect e: e:	dot.ca The contractor st any errors or omis ding with any work t.	nall check ssions to rk. All dra	the architect b awings remain	pefore
Elspeth SSUED F 223-05-10 1	www.top drawings. nd report a or procee e architect e: e: I Res OR A- 10:14:02	dot.ca The contractor st any errors or omis ding with any wor t.  identified and the second s	Revisio	Project No. 0043220	efore the
Elspeth SSUED F 223-05-10 1	www.top drawings. nd report a or procee e architect e: e: I Res OR A- 10:14:02	dot.ca The contractor sl any errors or omis ding with any work t. Sidence -118	Revisio	Project No.	efore the
Elspeth SSUED F 223-05-10 1	www.top drawings. nd report a or procee e architect e: e: I Res OR A- 10:14:02	dot.ca The contractor st any errors or omis ding with any wor t. Sidence -118 AM oning Applicatio	Revisio	Project No. 0043220 Drawing No	efore the
Elspeth SSUED F D23-05-10 1 roject Statu oof Plan cale:	www.top drawings. nd report a or procee e architect e: e: I Res OR A- 10:14:02	dot.ca The contractor st any errors or omis ding with any wor t.  identified and the second s	Revisio	Project No. 0043220 Drawing No	efore the



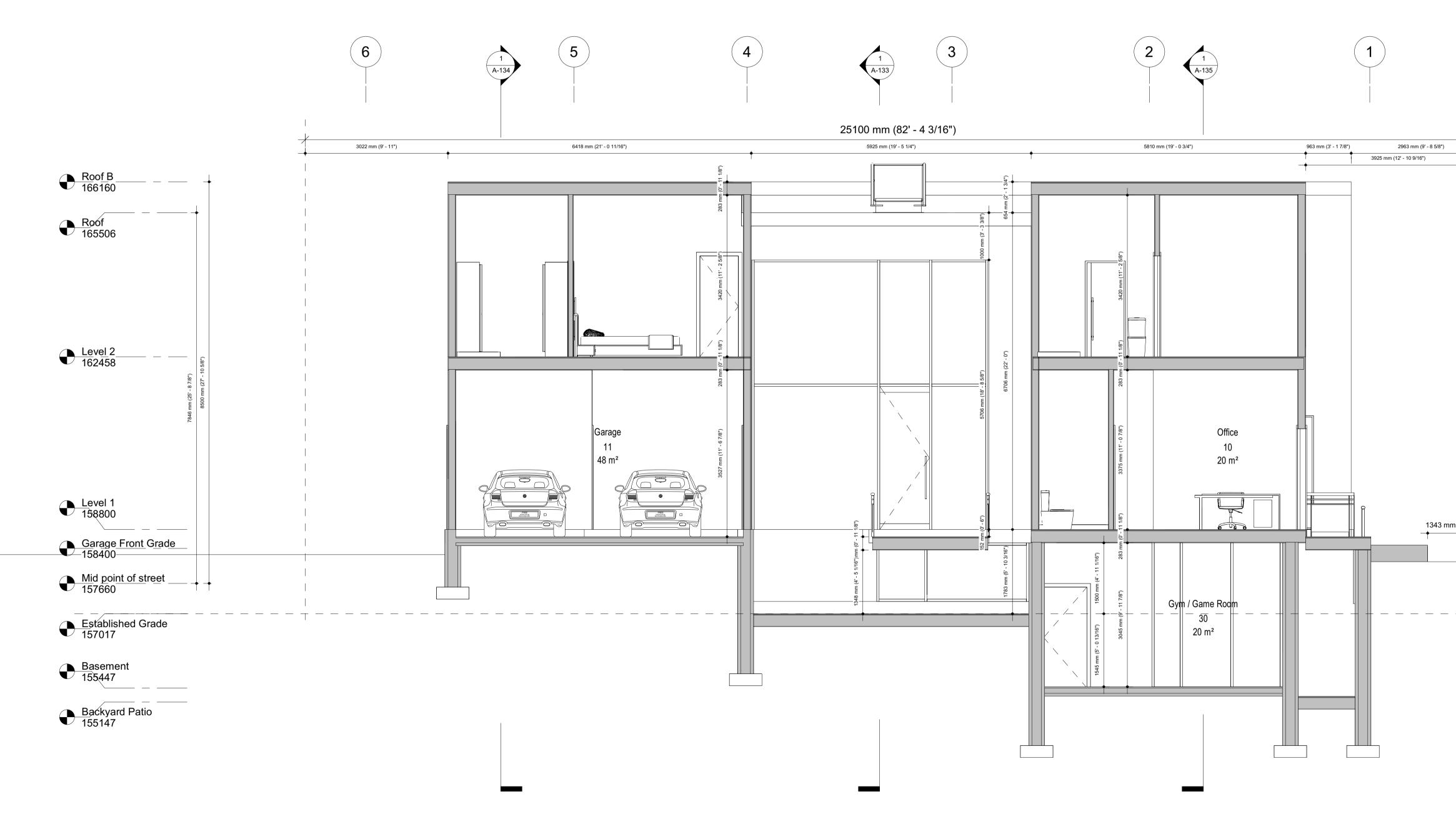




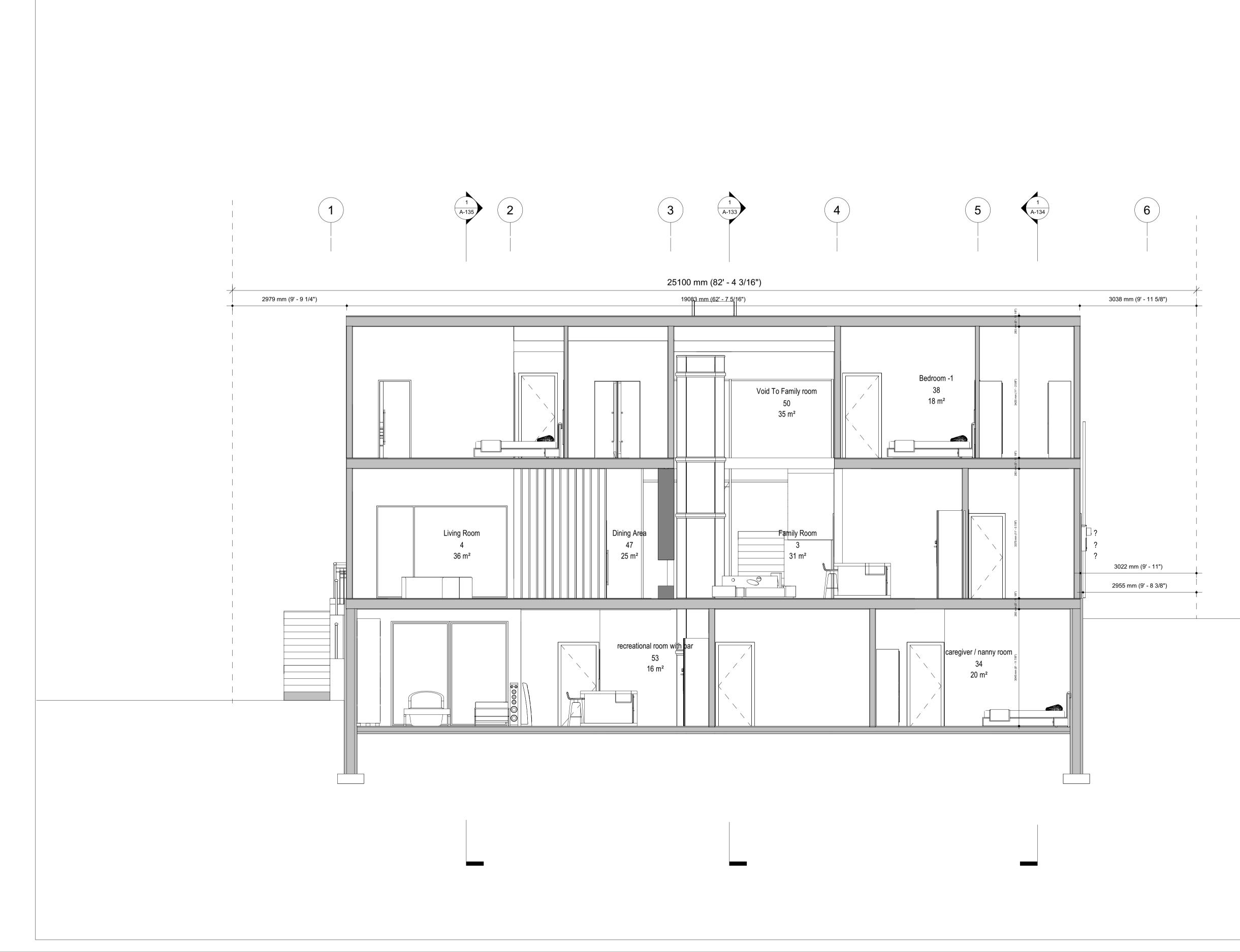


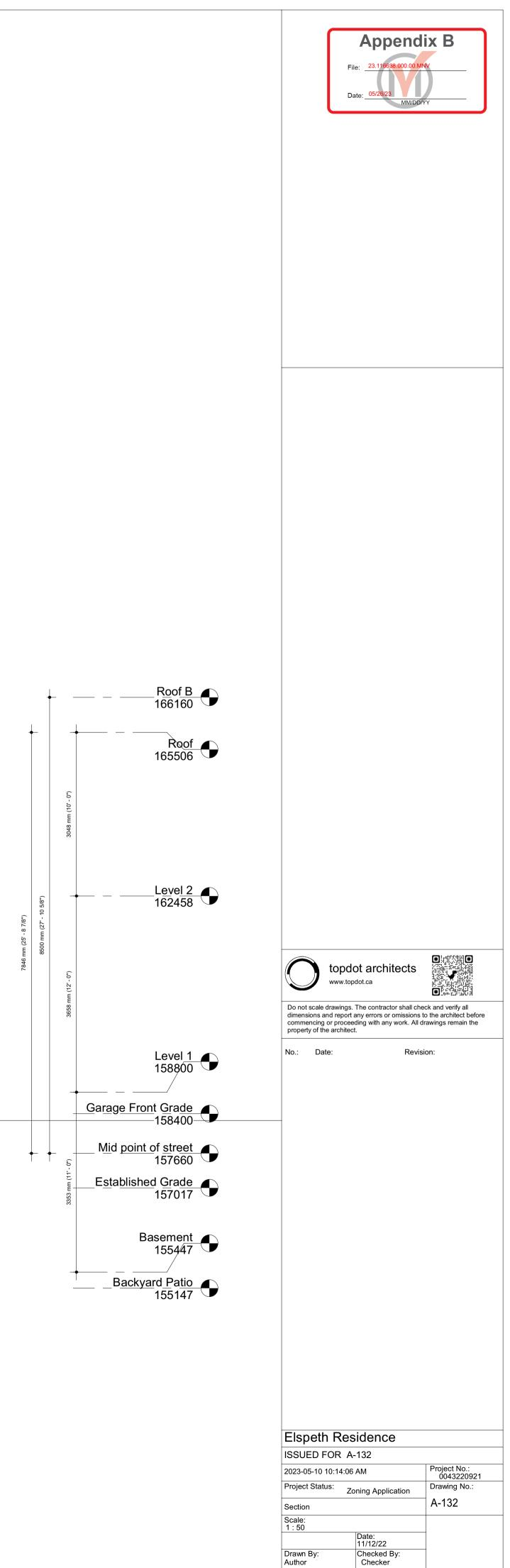


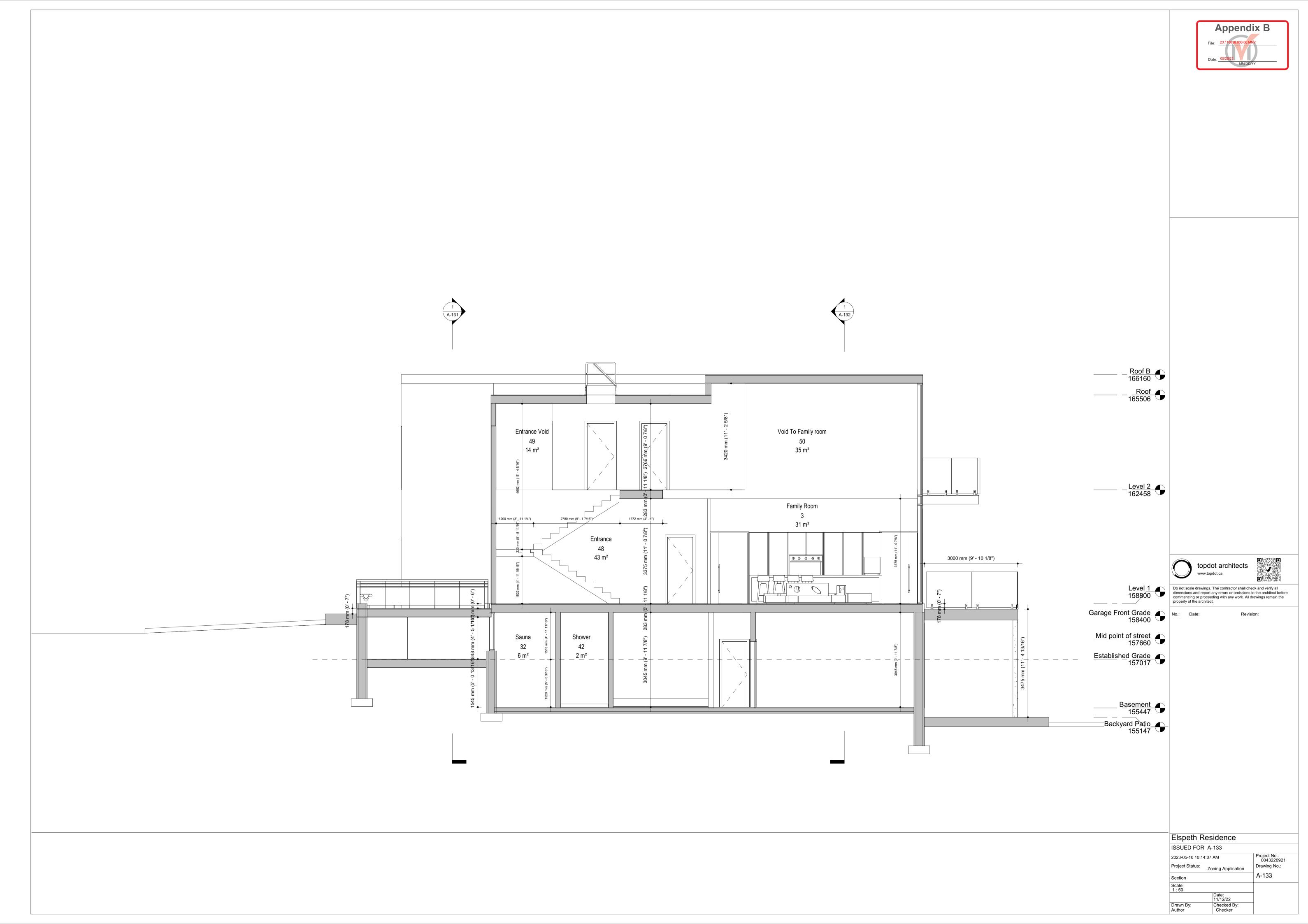
Γ	Append	ix B
	File: 23.116638.000.00.M	w
	Date: 05/26/23	·····
	Middo	
	dot architects	
<b>WWW</b> .1	topdot.ca	And verify all
Www.t	topdot.ca ys. The contractor shall che ort any errors or omissions seeding with any work. All c	to the architect before
www.t Do not scale drawing dimensions and repo commencing or proc property of the archit	topdot.ca ys. The contractor shall che ort any errors or omissions seeding with any work. All c	to the architect before Irawings remain the
www.t Do not scale drawing dimensions and repo commencing or proc property of the archit	topdot.ca gs. The contractor shall che ort any errors or omissions seeding with any work. All c sect.	to the architect before Irawings remain the
www.t Do not scale drawing dimensions and repo commencing or proc property of the archit	topdot.ca gs. The contractor shall che ort any errors or omissions seeding with any work. All c sect.	to the architect before Irawings remain the
www.t Do not scale drawing dimensions and repo commencing or proc property of the archit	topdot.ca gs. The contractor shall che ort any errors or omissions seeding with any work. All c sect.	to the architect before Irawings remain the
www.t Do not scale drawing dimensions and repo commencing or proc property of the archit	topdot.ca gs. The contractor shall che ort any errors or omissions seeding with any work. All c sect.	to the architect before Irawings remain the
www.t Do not scale drawing dimensions and repo commencing or proc property of the archit	topdot.ca gs. The contractor shall che ort any errors or omissions seeding with any work. All c sect.	to the architect before Irawings remain the
www.t Do not scale drawing dimensions and repo commencing or proc property of the archit	topdot.ca gs. The contractor shall che ort any errors or omissions seeding with any work. All c sect.	to the architect before Irawings remain the
www.t Do not scale drawing dimensions and repo commencing or proc property of the archit	topdot.ca gs. The contractor shall che ort any errors or omissions seeding with any work. All c sect.	to the architect before Irawings remain the
www.t Do not scale drawing dimensions and repo commencing or proc property of the archit	topdot.ca gs. The contractor shall che ort any errors or omissions seeding with any work. All c sect.	to the architect before Irawings remain the
Www.t Do not scale drawing dimensions and repo commencing or proc property of the archit	topdot.ca gs. The contractor shall che ort any errors or omissions seeding with any work. All c sect.	to the architect before Irawings remain the
www.t Do not scale drawing dimensions and repo commencing or proc property of the archit	topdot.ca gs. The contractor shall che ort any errors or omissions seeding with any work. All c sect.	to the architect before Irawings remain the
www.t Do not scale drawing dimensions and repo commencing or proc property of the archit	topdot.ca gs. The contractor shall che ort any errors or omissions seeding with any work. All c sect.	to the architect before Irawings remain the
www.t Do not scale drawing dimensions and repo commencing or proc property of the archit	topdot.ca gs. The contractor shall che ort any errors or omissions seeding with any work. All c sect.	to the architect before Irawings remain the
www.t Do not scale drawing dimensions and repo commencing or proc property of the archit	topdot.ca gs. The contractor shall che ort any errors or omissions seeding with any work. All c sect.	to the architect before Irawings remain the
www.t Do not scale drawing dimensions and repo commencing or proc property of the archit	topdot.ca gs. The contractor shall che ort any errors or omissions seeding with any work. All c sect.	to the architect before Irawings remain the
www.t Do not scale drawing dimensions and repo commencing or proc property of the archit	topdot.ca gs. The contractor shall che ort any errors or omissions seeding with any work. All c sect.	to the architect before Irawings remain the
www.t Do not scale drawing dimensions and repo commencing or proc property of the archit	topdot.ca ys. The contractor shall che ort any errors or omissions seeding with any work. All o tect. Revis	to the architect before Irawings remain the
vww.t Do not scale drawing dimensions and repo- commencing or proc- property of the archit lo.: Date: Date: Elspeth Re SSUED FOR	esidence A-123	to the architect before irawings remain the
www.t Do not scale drawing dimensions and repo commencing or proc property of the archit lo.: Date: Date: Elspeth Re SSUED FOR 023-05-10 10:14:0	esidence A-123	to the architect before Irawings remain the
www.t Do not scale drawing dimensions and repo- commencing or proc- property of the archit lo.: Date:	esidence A-123	b the architect before rawings remain the ion: Project No.: 0043220921
www.t Do not scale drawing dimensions and repo- commencing or proc- broperty of the archit lo.: Date: Date: Elspeth Re SSUED FOR 023-05-10 10:14:0 roject Status:	s. The contractor shall che ort any errors or omissions eeding with any work. All of eet. Revis essidence A-123 03 AM Zoning Application	Project No.: 0043220921 Drawing No.:
www.t Do not scale drawing dimensions and repo- commencing or proc- property of the archite lo.: Date:: Date:: Date:: Date:: Date:: Date:: Date::: Date::: Date::: Date:::: Date::::::::::::::::::::::::::::::::::::	esidence A-123 D3 AM Zoning Application	Project No.: 0043220921 Drawing No.:

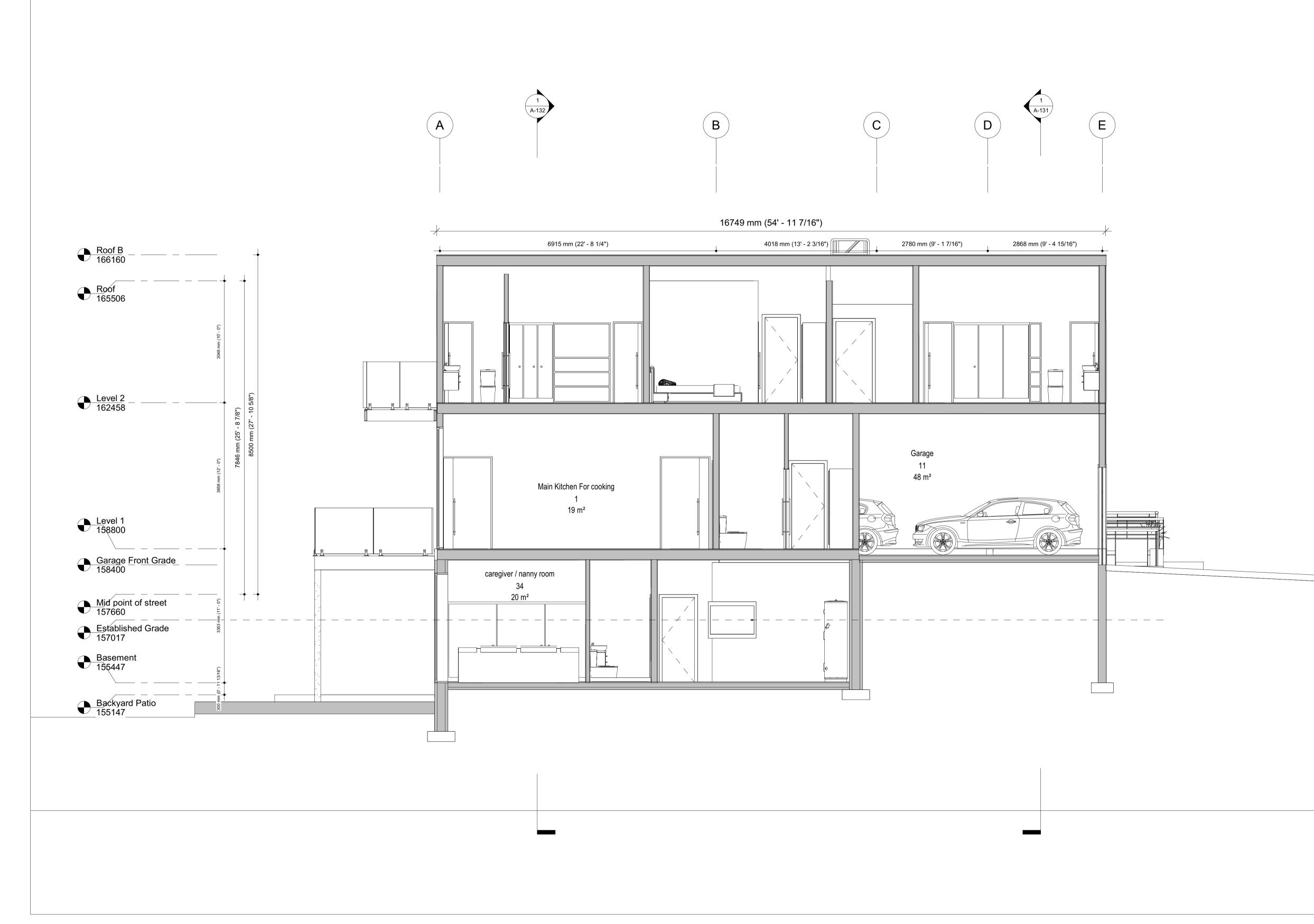



	File:       23.116638.000.00.MNV         Date:       05/26/23         MM/DD/YY
m (4' - 4 7/8")	by topdot architects         www.topdot.ca         Do not scale drawings. The contractor shall check and verify all dimensions and report any errors or omissions to the architect before commencing or proceeding with any work. All drawings remain the property of the architect.         No.:       Date:         Revision:
	Elspeth Residence
	ISSUED FOR A-131 2023-05-10 10:14:04 AM Project No.: 0043220921 Project Status: Zoning Application Section Section Cale: 1:50 Date: 10/11/20 Drawn By: Author Checked By: Checker

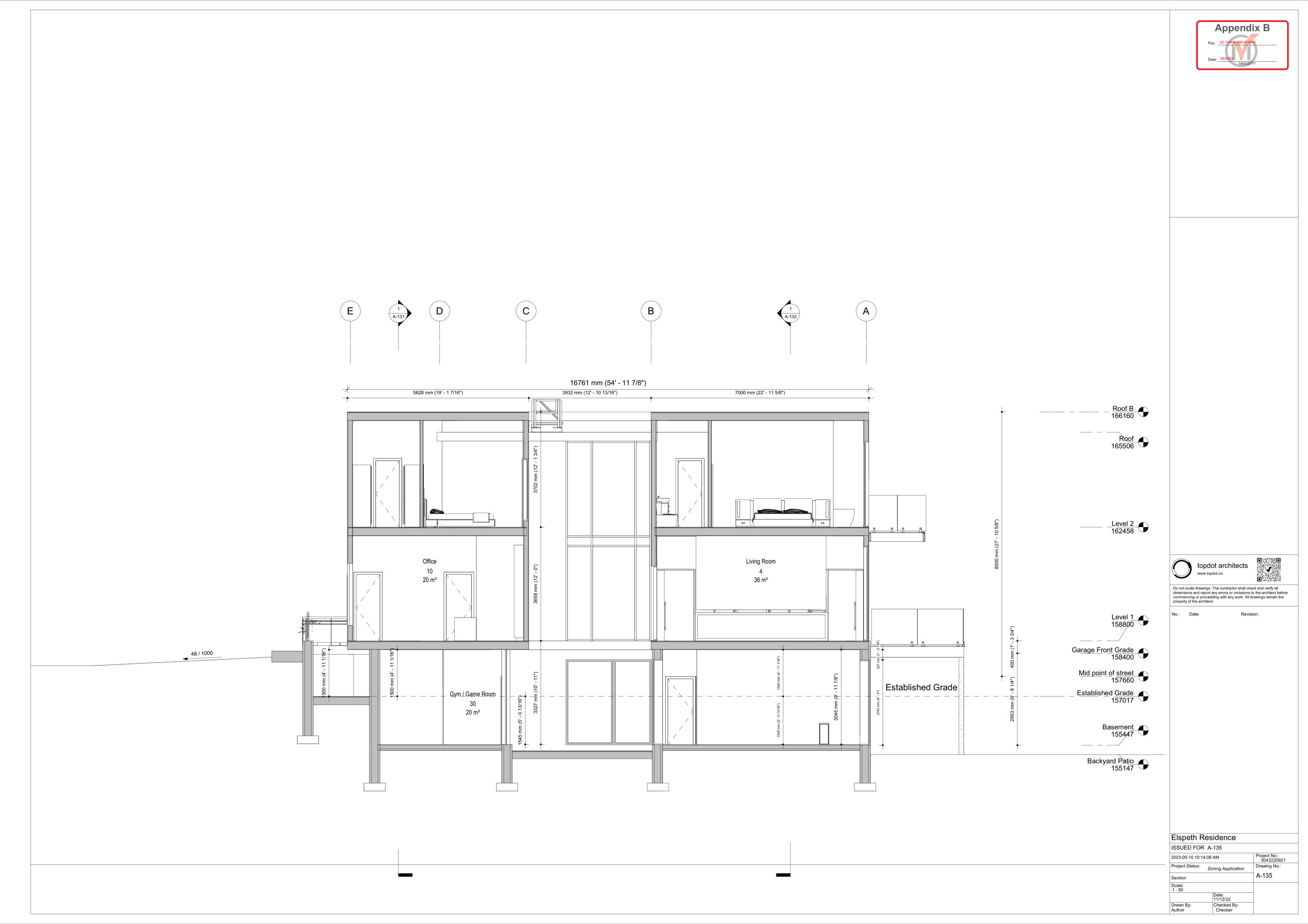












### Appendix "C" – A/47/23 Conditions of Approval

#### CONDITIONS TO BE ATTACHED TO ANY APPROVAL OF FILE A/047/23

- 1. The variances apply only to the proposed development as long as it remains; and
- That the variances apply only to the subject development, in substantial conformity with the plan(s) attached as Appendix "B" to this Staff Report, and that the Secretary-Treasurer receive written confirmation from the Director of Planning and Urban Design or designate that this condition has been fulfilled to his or her satisfaction.
- 3. Submission of a Tree Assessment and Preservation Plan, prepared by a qualified arborist in accordance with the City's Streetscape Manual (2009), as amended, to be reviewed and approved by the City, and that the Secretary-Treasurer receive written confirmation from Tree Preservation Technician or Director of Operations that this condition has been fulfilled to his/her satisfaction, and that any detailed Siting, Lot Grading and Servicing Plan required as a condition of approval reflects the Tree Assessment and Preservation Plan;
- 4. That prior to the commencement of construction or demolition, tree protection be erected and maintained around all trees on site in accordance with the City's Streetscape Manual, including street trees, in accordance with the City's Streetscape Manual (2009) as amended, and inspected by City Staff to the satisfaction of the Tree Preservation Technician or Director of Operations; and
- 5. That tree replacements be provided and/or tree replacement fees be paid to the City if required in accordance with the Tree Assessment and Preservation Plan, and that the Secretary-Treasurer receive written confirmation that this condition has been fulfilled to the satisfaction of the Tree Preservation Technician or Director of Operations.
- 6. That the applicant satisfies the requirements of the TRCA, financial or otherwise, as indicated in their letter to the Secretary-Treasurer attached as Appendix "D" to this Staff Report, to the satisfaction of the TRCA, and that the Secretary-Treasurer receive written confirmation that this condition has been fulfilled to the satisfaction of the TRCA.

## CONDITIONS PREPARED BY:

Mohanmad

Hussnain Mohammad, Planner 1, Zoning and Special Projects

Appendix "D" – TRCA Comments

From:	Joshua Lacaria
To:	Mohammad, Hussnain
Subject:	CFN 68438.06 - A/047/23 - 4 Elspeth Place, Markham
Date:	April 24, 2023 10:44:39 AM
Attachments:	image003.png

#### Hi Hussnain,

Thank you for the opportunity to review the first submission of the above-noted Minor Variance Application received by the Toronto and Region Conservation Authority (TRCA) on April 6, 2023. The purpose of this letter is to provide our comments for A/047/23 at 4 Elspeth Place in the City of Markham. These comments will be uploaded to ePlan.

#### Understanding of the Proposal:

It is our understanding that the applicant is requesting the following variances from the City of Markham's Zoning By-law to permit:

- to permit a maximum building height of 8.5m, whereas the By-law permits a maximum flat roof building height of 8m;
- ii. to permit a maximum floor area ratio of 59.1 percent, whereas the By-law permits a maximum floor area of 50 percent; and,
- to permit a basement window well encroachment of 56"; whereas the By-law permits a maximum encroachment of 18" into the iii. required front yard setback.

We understand that the above Minor Variances will facilitate a two-storey single detached dwelling.

#### **Policy Context:**

TRCA Regulation and Policy:

The subject property is partially within TRCA's Regulated Area as the property is within a gradual valley slope associated with a tributary of the Don River Watershed. In accordance with Ontario Regulation 166/06, as amended, (Development Interference with Wetlands and Alteration to Shorelines and Watercourses), a permit is required from the TRCA prior to any of the following works taking place within TRCA's Regulated Area:

'Development' is defined as:

- I. the construction, reconstruction, erection or placing of a building or structure of any kind,
- II. any change to a building or structure that would have the effect of altering the use or potential,
- III. use of the building or structure, increasing the size of the building or structure or increasing the number of dwelling units in the building or structure.
- IV. site grading, the temporary or permanent placing, dumping or removal of any material originating on the site or elsewhere.

Please note, in accordance with Ontario Regulation 686/21 and Ontario Regulation 596/22, TRCA's review does not include non-mandatory comments outside of our core planning mandate, such as comments pertaining to provincial or municipal natural heritage matters.

#### **Application Specific Comments**

As stated above, the subject property is within a gradual valley slope. Based on a review of TRCA's screening map, Lidar data, provincial technical guidelines, and the proposed development (two-storey detached dwelling, accessory structures, driveway), TRCA has no concerns regarding the proposed development as it relates to this Minor Variance Application. As the proposed development is within the TRCA's Regulated Area under Ontario Regulation 166/06, as amended, a permit from TRCA will be required and through the permitting process, TRCA staff will review and further comment on erosion and sediment control (ESC) plan and grading plan. Accordingly, TRCA has no objection to the requested Minor Variances subject to the recommended conditions below.

If additional approvals beyond this Minor Variance Application is required for this property, please circulate the details to TRCA for review.

#### **Application Review Fee**

As per TRCA's role as a commenting agency for Planning Act application circulated by member municipalities to assess whether a proposed development may be impacted by TRCA, the applicant is advised that the TRCA has implemented a fee schedule for our planning application review services. The submitted application is subject to a review fee in the amount of \$660 (2022 TRCA Planning Fee Schedule - Residential Minor). This fee can be submitted via Checkfront Online Payment System. I have not copied the Agent/Owner to provide the City of Markham the opportunity to review. Please forward this letter to the Agent/Owner upon completion of review.

#### Recommendation

In light of the above, TRCA staff have no objection to the approval of the Minor Variance Application A/047/23 subject to the following conditions.

- 1. That the outstanding review fee in the amount of \$660\* (2022 Planning Fee Schedule Minor Variance Residential Minor) be remitted to TRCA.
- 2. That the applicant obtains a permit from the TRCA under Ontario Regulation 166/06, as amended, for the proposed works.
  - Note: As part of the Permit application, TRCA will require the below items submitted to our office by email:
    - Complete Permit Application Form link
    - Legal Survey
    - · Site Plan demonstrating the location and dimension of the proposed works.
    - Architectural Drawings
    - · Grading Plan (please avoid substantial grading and if retaining walls are proposed, please ensure the height of the retaining walls are no greater than 1 metre.)
    - · Erosion and Sediment Control Plan (ESC) measures around the construction area and tree protection measures for the trees in the rear yard. Please refer to the "Erosion and Sediment Control Design and Submission Requirements", available at: https://s3-cacentral-1.amazonaws.com/trcaca/app/uploads/2020/01/30145157/ESC-Guide-for-Urban-Construction\_FINAL.pdf.
    - · Landscape plan if any planting is proposed as part of the current development. If any planting is proposed, please ensure they are native non-invasive to TRCA's jurisdiction.
    - TRCA Permit Review fee of \$995\* (2022 Planning Fee Schedule Works on Private Residential Property Standard). An invoice will be emailed upon receipt of a complete permit application.

\*The above fees are based on our current fee schedule, dated November 2022. Please note that applications are subject to the fee schedule effective at the time of the fee submission.

I trust these comments are of assistance. Should you have further questions do not hesitate to contact me.

Regards,

#### Joshua Lacaria, MES (PI) Planner I - York East Review Area Development Planning and Permits | Development and Engineering Services Toronto and Region Conservation Authority (TRCA)

T: <u>(437) 880 2347</u>

E: Joshua.lacaria@trca.ca A: 101 Exchange Avenue, Vaughan, ON, L4K 5R6 | trca.ca



 From: DoNotReplyMHON@avolvecloud.com <DoNotReplyMHON@avolvecloud.com>

 Sent: Thursday, April 6, 2023 10:57 AM

 To: York Plan <<u>vorkplan@trca.ca</u>>

 Subject: \_EXT\_ TRCA Department Review cycle #1 Assignment for 23.116638.000.00.MNV

#### \_EXT\_ TRCA Department Review cycle #1 Assignment

Attention TRCA:

You have been assigned a task on Project: 23.116638.000.00.MNV

The due date for this task is: 4/24/2023 10:56:00 AM

#### Task Instructions:

- Accept your Task immediately.

- Perform your technical review and update the status of your review by selecting:

 $\ensuremath{\textbf{Commented}}$  - this means that  $\underline{\ensuremath{\textbf{you}}}$  are providing comments and expect

an applicant response prior to your final acceptance, or

Accepted - this mean that you have reviewed the drawings and documents,

have no further issues and acknowledge that the application will be

recommended for approval/draft approval (depending on application type)

Project:	23.116638.000.00.MNV
Project Name:	A/047/23 - 4 Elspeth Place - as it relates to proposed two storey single detached dwelling
Project Location:	4 Elspeth Pl, Thornhill, ON, L3T 1C4
Task:	Discipline Review
	Reviewer ePLAN Login

If you do not have access to the specified folder, please contact the Project Administrator.

Please do not reply to this email.